Sendai Framework for Disaster Risk Reduction: Space-Based Technology to Report on Sendai


UN International Conference on Space-Based Technologies for DRR (Beijing, China) 24 October 2018 Mr Timothy Wilcox UNISDR (Asia and Pacific Region)

for Disaster Risk Reduction 2015 - 2030



What is the Sendai Framework for DRR?

- Voluntary Global Framework agreed by United Nations General Assembly in 2015
- Outcome is to: reduce disaster risk, losses of lives, livelihoods and health in economic, physical, social, cultural and environmental assets of persons, businesses, communities and countries.





There are 4 Priority Areas of the Framework

Priority # 1: Understanding Disaster Risk

"Policies and practices for disaster risk management should be based on an understanding of disaster risk "

Such knowledge can be leveraged for the purpose of pre-disaster risk assessment, for prevention and mitigation.



SBT in Priority 1 - National and Local Levels:

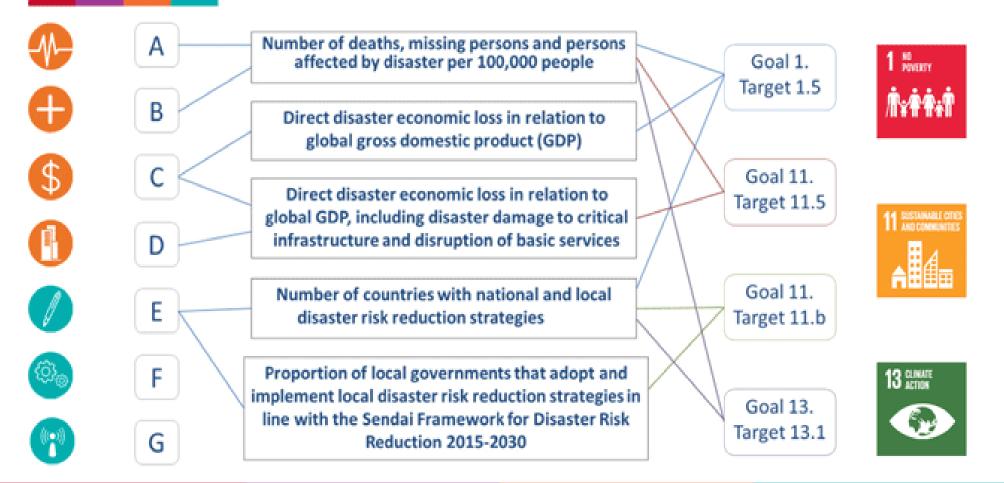
To promote real time access to reliable data, make use of space and in-situ information, including geographic information systems (GIS), and use information and communications technology innovations to enhance measurement tools and the collection, analysis and dissemination of data.

SBT in Priority 1 - Global and Regional Levels:

To promote and enhance, through international cooperation, including technology transfer, access to and the sharing and use of non-sensitive data and information, as appropriate, communications and geospatial and **space-based technologies** and related services; maintain and strengthen in situ and remotelysensed earth and climate observations.

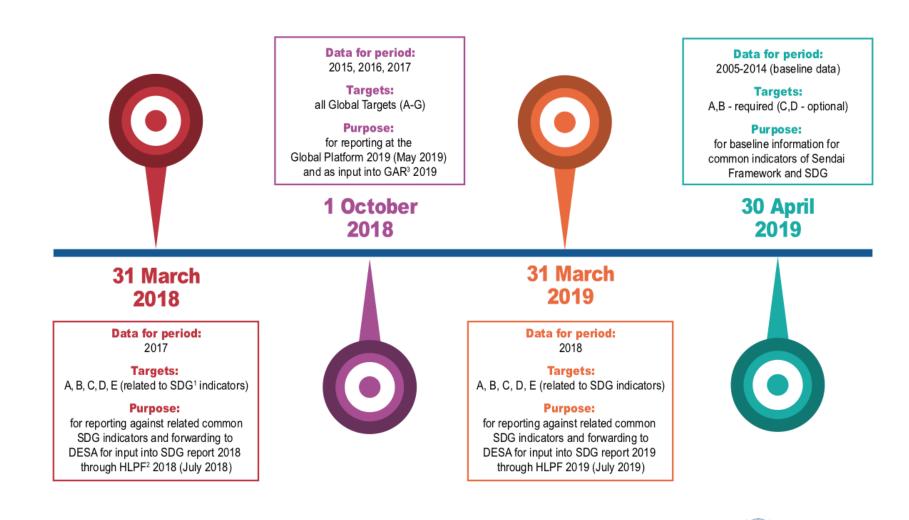


SUSTAINABLE GOALS





Reporting Requirements for Sendai Framework Monitoring Process for 2018 and 2019



¹SDGs: Sustainable Development Goals

² HLPF: High Level Political Forum

3 GAR: Global Assessment Report (GAR) on DRR







In support of the Sendai Framework for Disaster Risk Reduction 2015 - 2030

Challenges in Reporting Sendai

Reporting to date revealed data gaps:

- <u>Sendai Targets C and D</u> on Economic Loss and damage to Critical Infrastructure data were the lowest reported (about 40% response rate).
- Geospatial data does not always exist, particularly in developing countries.



• Data that does exist is not always available (even between Government Ministries) or used as there is a low technical capacity to interpret and understand.

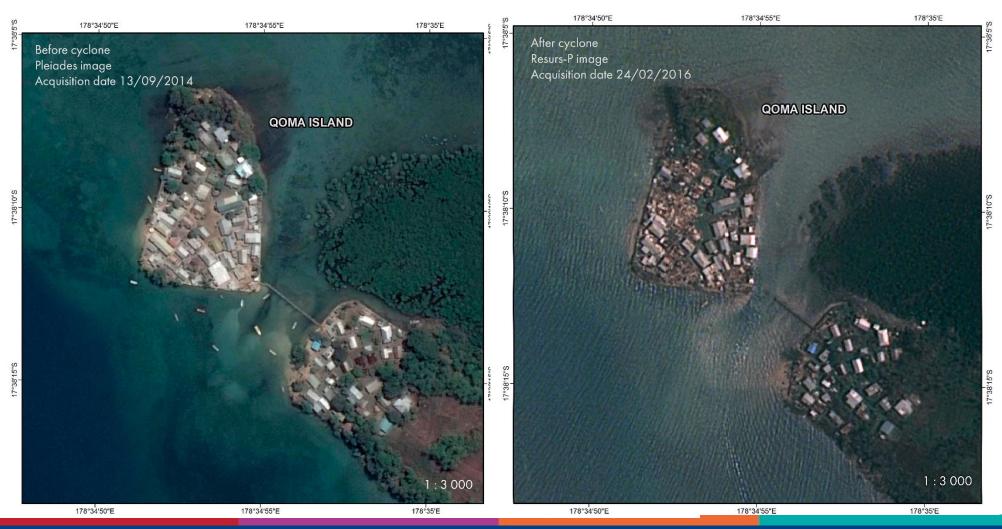


Space-Based Technology Can Assist

Countries can greatly benefit from Space-Based Technology shared by other nations, particularly in:

- 1. Risk Assessments <u>before</u> a Disaster
- 2. Damage Assessments <u>after</u> a Disaster (e.g. agricultural crops)
- 3. Data can be used to report on Sendai and SDGs

Example: Cyclone Winston 2016 (Fiji)



In support of the Sendai Framework for Disaster Risk Reduction 2015 - 2030



Data before Disasters

- 1. Collect and share geospatial data not just after but also <u>before</u> the hazard / disaster event:
 - This will improve damage assessments through comparison of more recent before and after imagery;
 - Increase effectiveness of risk assessments to prevent the disasters
- 2. Must make data publically available.
- 3. Must make data publically understandable and user friendly.



Key Points

- Sendai (like SDGs) identifies a clear role for Space-Based Technology in implementation and monitoring.
- Large benefits from SBT shared by other nations (e.g. reducing risk through better assessments and improving damage assessment data)
- SBT agencies should become a key partner in the Sendai and SDG Reporting process.
- Invite SBT agencies to be part of national DRR strategy development work to include them from the beginning.



Mr Timothy Wilcox Regional Office for Asia Pacific UNISDR Bangkok, THAILAND

Phone: +66 2288 2745 email: wilcoxt@un.org

In support of the Sendai Framework for Disaster Risk Reduction 2015 - 2030

