

Status and Data Applications of China Highresolution Earth Observation System

Earth Observation System and Data Center, CNSA Sep, 2016



Outlines



- > Introduction
- **▶** Development of the Space-based System
- **CHEOS Data Platform**
- > Applications of CHEOS Data





Outlines



> Introduction

- ➤ Development of the Space-based System
- > CHEOS Data Platform
- ➤ Applications of CHEOS Data





Introduction



What's CHEOS



China High-resolution Earth Observation System





Introduction



- > What's CHEOS
 - --One of the major national science and technology projects;
- --Integrated Systems, such as Space-based system, near space system, aerial system, ground system and also application system;
 - --with high temporal, spatial and spectral resolution
 - -- to achieve, Observations Information Decision
- **➤** Who's leading this project
 - -- The Earth Observation System and Data Center, CNSA





Outlines



- > Introduction
- **▶** Development of the Space-based System
- > CHEOS Data Platform
- ➤ Applications of CHEOS Data







- > GaoFen or GF series
 - -- GaoFen means high resolution in Chinese
- > Several satellites of the GF series are launched till now
 - --GF-1, Apr. 2013
 - --GF-2, Aug. 2014
 - --GF-4, Dec. 2015
 - --GF-3, Aug. 2016.....
- Other satellites have been planed
 - --GF-5, payloads for atmospheric environment observation
 - --GF-6, 2m pan and 8m multi-spectral camera
 - --GF-7, to measure elevation.....







▶ GF-1 details

--645km,10:30a.m.(LST),Polar Satellite

> Two payloads

High- resolution. cameras	Wave- length	Pan	0.45~0.89µm
		Multi- spectral	B1:0.45~0.52; B2:0.52~0.59; B3:0.63~0.69; B4:0.77~0.89.
	Spatial Res.	Pan Multi- spectral	2m 8m
	Swath Data	68km with two cameras	
	Quant.	10 bits	
	Revisit	≤4days at equator (roll near 25°)	

	Wave- length (µm)	Multi- spectral	B1:0.45~0.52; B2:0.52~0.59; B3:0.63~0.69; B4:0.77~0.89.	
wide-field imager	Spatial Res.	Multi- spectral	16m	
(mosaic)	Swath	830km wi	th 4 cameras	
	Data Quant.	10 bits		
	Revisit	≤4 days at equator (no need to roll)		







- **➢ GF-2** details
 - --631km,Polar Satellite
- > One payload

High- resolution. cameras	Wave- length (µm)	Pan	0.45~0.89
		Multi-spectral	B1:0.45~0.52; B2:0.52~0.59; B3:0.63~0.69; B4:0.77~0.89.
	Spatial	Pan	0.81m
	Res.	Multi- spectral	3.24m
	Swath	45km	
	Data Quant.	10 bits	
	Revisit	≤4 days at equator (roll near 25°)	







- **➢ GF-3** details
 - --755km,Polar Satellite
- One payload
 - --multi-polarized C-band Synthetic Aperture Radar (SAR)
 - --SAR package can operate in 12 different working modes, from high-resolution (1 m) to large-swath (650 km), and from maritime imaging to combined land/water imaging







- > GF-4 details
 - --Geostationary Satellite
- > One payload

High- resolution cameras	Wave- length	Pan	0.45~0.89
		Multi-spectral	B1:0.45~0.52; B2:0.52~0.59; B3:0.63~0.69; B4:0.76~0.90; B5:3.5~4.1.
	Spatial Res	Pan	50m
		Multi- spectral	B1~B4:50m B5:400m
	Swath	$400 \text{km} \times 400 \text{km}$	





Outlines



- > Introduction
- ➤ Development of the Space-based System
- **CHEOS Data Platform**
- ➤ Applications of CHEOS Data





CHEOS Data Platform



- CHEOS Data Platform
 - --Integrated Data Platform, serve with much information



16 different ministries

BODD用综合信息服务共享平台

SOUTH RANGE BROOM BRIEF FICKS 1960年 DRIVE RANGESTE - 1-1 ENGINE NAMES

STATE - TALEST - TALESTON

(1960年)

(19

26 branches in provinces





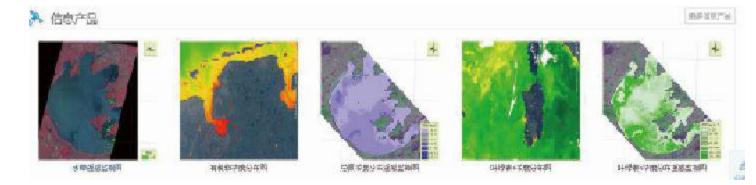


CHEOS Data Platform



- > CHEOS Data Platform
 - -- Data access
 - --Software
 - -- Lists of products
 - -- Typical application









CHEOS Data Platform



- > CHEOS Data Platform
 - --Remote Sensing Based Service



Natural heritage sites for travelers



RS based research of B-H-T region

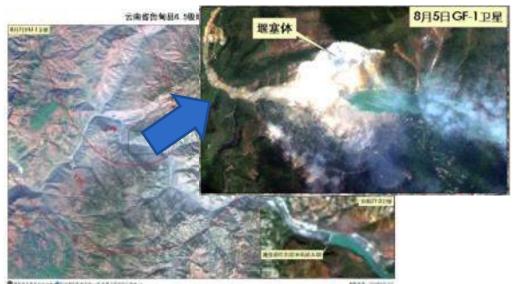




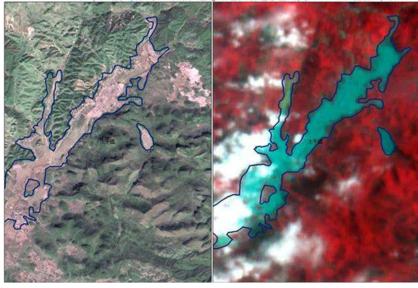


1.Observation

- **■** Disaster episode
- **■** Disaster area monitoring



Using GF-1 image to monitor landslide dams after 6.5 earthquake in Aug.3, 2014.



After heavy rainstorm, a large rain lake was formed in low-lying valley.








1.Observation

■ Analysis geological disasters with DEM data



GF-1 2m/8m data with DEM



数据源。GF-2数数

GF-2 0.8m/3.2m data with DEM








1.Observation

■ Closely look at Typhoon!










1.Observation

Continuous observation focus on the eye of Typhoon

That would help to find out how typhoon evolves

Speed, move and estimated damage



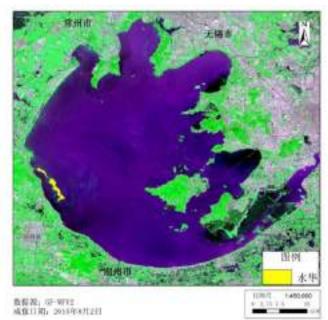




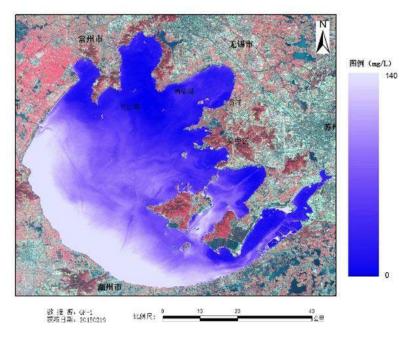


1.Observation

- **■** Water bloom distribution product
- **■** Suspended matter distribution



Monitor the distribution of water bloom in Faihu Lake.



Monitor the distribution of suspended 20 mater in Taihu Lake.





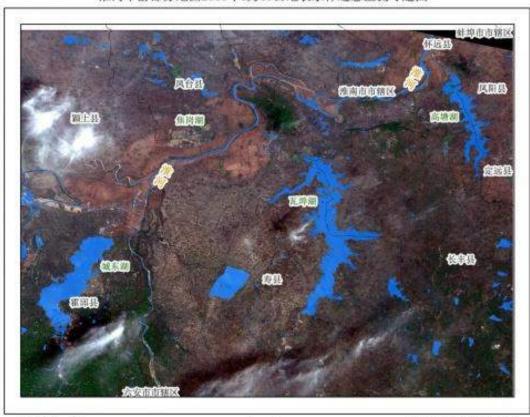
1.Observation

■ Range monitoring product of main reservoirs and lakes in China

淮河中游部分地区2015年6月19日地表水体遥感监测专题图

Monitor land surface water in middle reaches of Huaihe River.





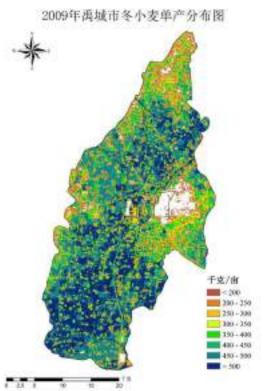


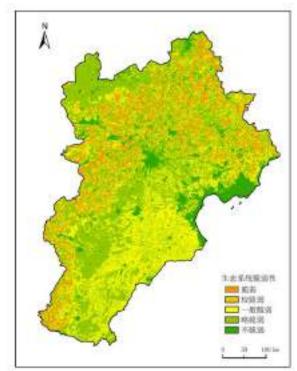


2.Information

- **■Product of corps**
- **■**Ecological vulnerability
- **Economic development**

level





product distribution image

Winter wheat per unit yield Ecological system vulnerability products of Beijing-Tianjin-Hebei



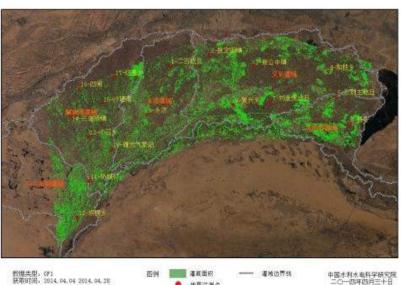




2.Information

■ Irrigation area remote sensing monitoring product

何套灌区实际灌溉面积监测专题图(2014年4月28日)



Actual irrigation area in April 28 2014.



Actual irrigation area in June 1 2014.



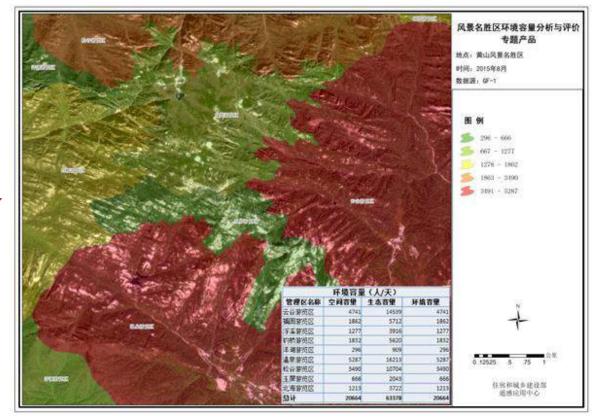




2. Information

■ Analysis and evaluation of environmental capacity in scenic area product

Evaluation of the environmental capacity of Mount Huangshan Scenic Area





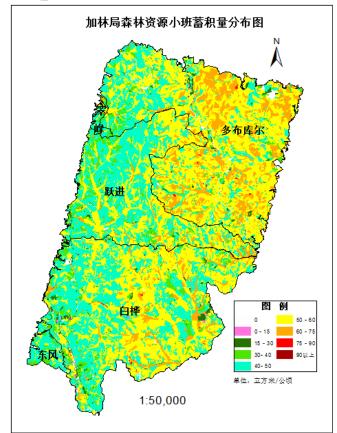




2.Information

■ Provincial level forest volume distribution product

Small spots forest volume distribution map of Jiagedaqi Forestry Bureau in southeast Greater Khingan Range





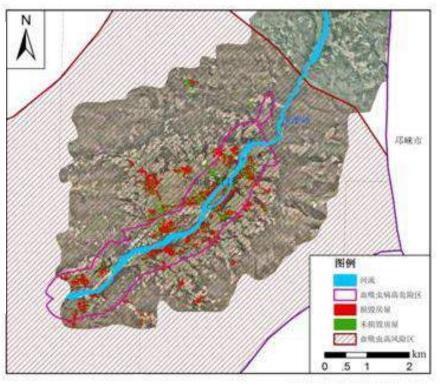




3.Decision

■ Risk ranking for regional infectious diseases

Using GF-1 2m/8m and 16m data to evaluate the risk of schistosomiasis in Longmen region, Ya'an City, Sichuan province after Ya'an earthquake in 2013.



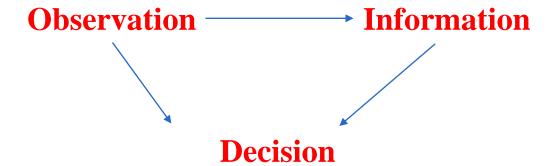






3 Decision

■ All Information extract from remote sensing observation are aiming to assistant decision



All above mentioned products and applications can be found here:

http://gfplatform.cnsa.gov.cn (English Version is coming soon)







Thanks for your time and attention!

