7th Annual UN-SPIDER Conference in Beijing

United Nations International Conference on Space-based Technologies for Disaster Risk Reduction - "Building resilience through Integrated Applications"

Plenary Session 1 - Policy and institutional arrangements for integrating 'space' in DRR decision making 23 October 2017

## Integrating "space" in DRR decision making at regional and international level:

Emergency Management the EU Copernicus Emergency Management Service

Fabio Giulio-Tonolo, ITHACA, Italy - info@ithacaweb.org Slides jointly prepared with e-GEOS and JRC



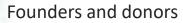
## ITHACA

Non-profit association, Italy

### Mission

Use of Geomatics techniques in support of emergency management, with a focus on disaster preparedness and response

Anniversary







In cooperation with:



#### Intro

Copernicus

As highlighted in the Conference information note:

- a growing number of **disaster management organizations** are using **Earth Observation** (EO) images and **Geographic Information Systems** (GIS) for **disaster management**,
- the challenge lies in **supporting these efforts with relevant policy** also at **regional** and **international level**.

Emergencies have no boundaries, from Space In this context the European Union is offering to actors involved in the emergency management the Copernicus Emergency Management Service (Copernicus EMS), a fully operational service which provides geospatial information addressing emergency response, prevention, preparedness, disaster risk reduction or recovery phases







## **Copernicus Programme**

Copernicus

Copernicus is a European Union Programme, coordinated and managed by the European Commission, aimed at **developing European information services based on satellite Earth Observation and in situ (non-space) data**.

Six **Copernicus Services** transform satellite and in situ data into **value-added information**, specifically:





## **Copernicus** Programme

Copernicus

Copernicus is a European Union Programme, coordinated and managed by the European Commission, aimed at **developing European information services based on satellite Earth Observation and in situ (non-space) data**.

Furthemore the **Sentinel Satellites** are developed for the specific needs of the Copernicus programme.

<section-header>

 Schwarz
 Schwarz



## ITHACA and COPERNICUS

Why is **ITHACA** presenting the EU Copernicus Emergency Management Service today?



Ithaca is part of the Copernicus EMS – Rapid Mapping Service Provider consortium led by e-GEOS (Italy) with GAF (Germany), SIRS (France), SERTIT (France) and DLR (Germany)





Ithaca is involved also in the **Copernicus Global Land service** (member of the **Service Provider** consortium for the **Hot Spot Monitoring** service) and in the **Copernicus In Situ component** (Consultancy service for the European Environment Agency), both led by **e-GEOS**.

## Copernicus EMS - Modules

#### Emergency Management

/A

## emergency.copernicus.eu



0.4



Emergency Management Service

Contract where a subscription of the contract of the contract

al man-mad

#### Copernicus Emergency Management Service

Copernicus Emergency Management Service (Copernicus EMS) provides information for emergency response in relation to different types of disasters, including meteorological

ctivities. Three modules constitute the Copernicus

#### Copernicus EMS - Mapping

Dereration in the local of

The Experiment EMS - Mapping addresses, with wendback sciences, a while range of emergency situations resulting from natural or man-made disaction. Saterlite imagety is used as the main disassure. The service cross in perfection

	Presents	+	Severa Signal
£.	Toursamis	i.	THERE & A CALLER & C.
to	Exercitive address.	5	Technological disasters
1	Landslides Creek		Woman Indian or Inda

#### European Flood Awareness System

The European Hoad Awareness System (EFAE) is the first operational system that monitors and ferecasts flood events access Europe. St provides its partners



European Flood Awarment System

#### European Forest Fire Information System (EFFIS) and Global Wildfire Information System (GWIS)

The European Fareet Fire Information System (EFFIS) mentions fareet fire activity in neuro-east time and archives instancial adversation on foreity fires in Europe, Pilotta East and North Africa. The Gisman Widdles Pilottamates System (EVPIII) is a senio location of the Component 195



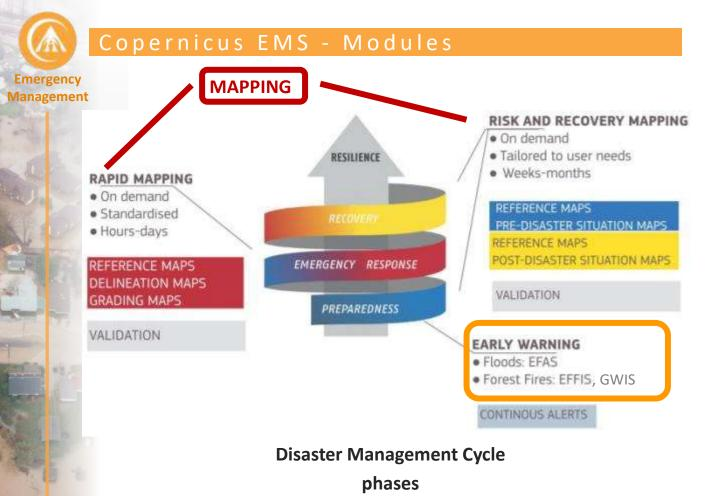
**FFFTS and GWES System** 

European Commission

EARLY WARNING

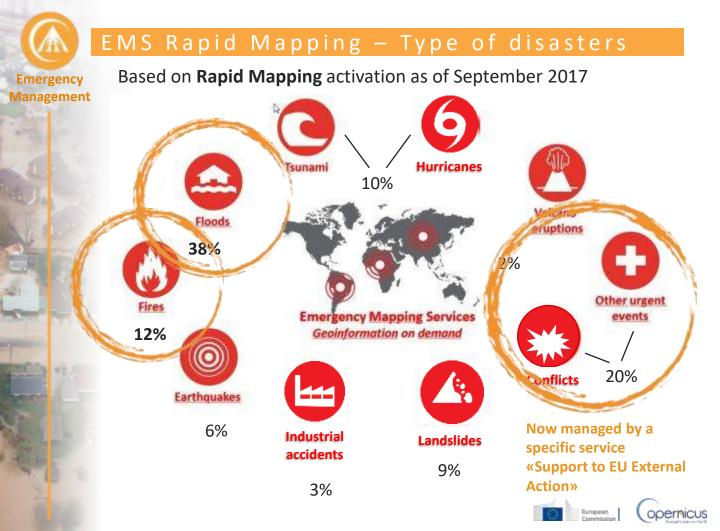


#### MAPPING









## EMS Mapping – Operational actors

#### Emergency Management

#### **Authorized Users**

Generally Civil Protection Authorities or other National Focal Points, they can submit a request for activation to the ERCC

#### DG JRC

Joint Research Centre, technical supervision of operations, management of dissemination platforms



#### ERCC @DG ECHO

The Emergency Response Coordination Centre, interface with users, authorisation of all EMS activation requests, 24/7

#### ESA

The European Space Agency (REACT), providing to the Mapping service provider rush access to EO data

#### Service Provider

Private sector consortia, in charge of the production (from defining products, ordering and analysing imagery, to producing the final output)





### Rapid Mapping

Emergency Management Portfolio

- **Reference maps** prior to the disaster event, for comparative purpose as a baseline for generating post-emergency products.
- Delineation maps (with monitoring option) outline the extent of the area affected by the event.
- **Grading maps** (with monitoring option) provide an assessment of the impact caused by the disaster.
- Activation Extent Map, atlas of the maps produced

Areas covered by Activations (as of Sept 2017)

- 53% Regional (EU)
- 47% International (Outside EU)

Who is activating the service? (as of Sept 2017)

- 40% EC Services
- 60% EU National Focal Points (also outside EU)





Emergency Management

## Summer 2017

33 activations in August and September mainly related to:

**Regional level** (supporting European actors)



**20** for Forest Fires (16 EU + 4 Outside EU): 4 Reference, 55 Delineation, 76 Grading maps

International level (supporting international community)



**9** for Hurricanes (Harvey, Irma, Maria) in Atlantic Ocean: 26 Reference, 54 Delineation, 28 Grading maps



2 for Earthquakes in Mexico: 16 Grading maps





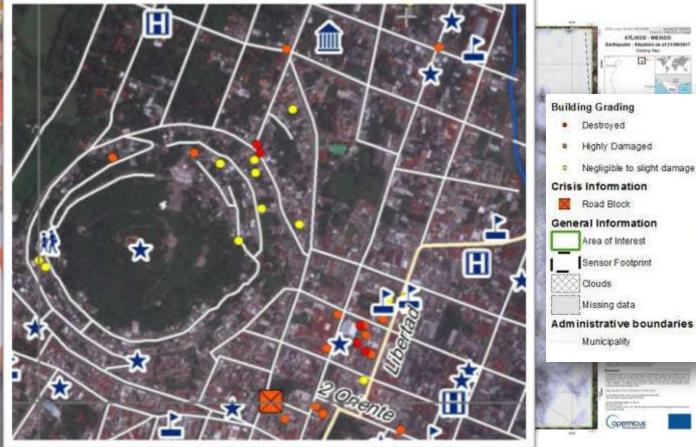
## Rapid Mapping - Examples



#### Emergency

m

## [EMSR244] Atlixico: Grading Map

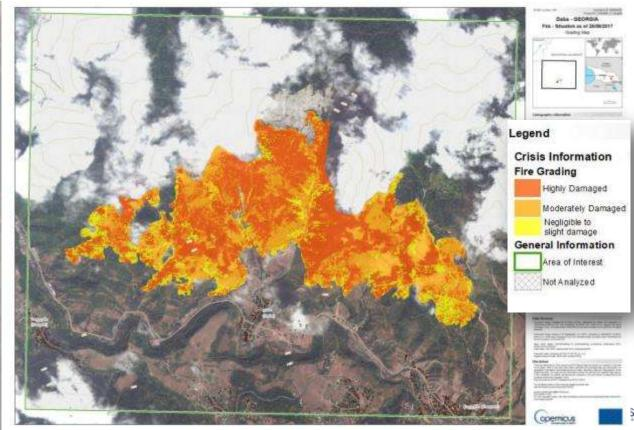


# Rapid Mapping - Examples



#### [EMSR226] Daba: Grading Map

Emergency Managemen



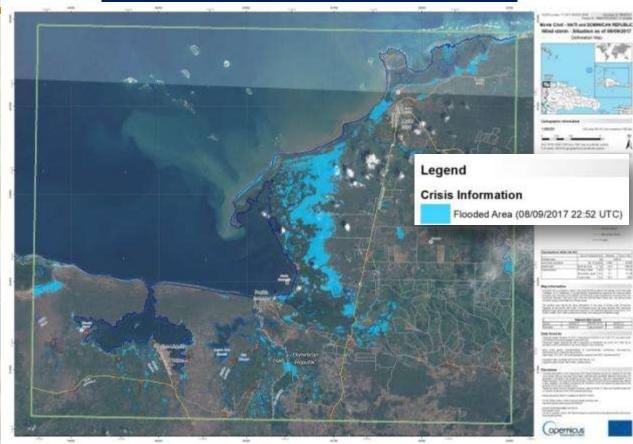
## Rapid Mapping - Examples

## [EMSR233] Monte Cristi: Delineation Map



Emergency Managemei

Æ



## Risk & Recovery Mapping

Emergency Management Type of maps/analyses included in the Portfolio

- Pre-disaster situation when providing support to disaster prevention and preparedness actions (Hazard exposure, vulnerability, resilience, risk status, evacuation plans and modelling scenarios....)
- Post-disaster situation when providing support after a disaster, such as reconstruction planning and progress monitoring (Post-disaster needs assessment, recovery plans, reconstruction/rehabilitation monitoring, including Internally Displaced Persons (IDP) and refugee camps monitoring)
  Who is activating?
- Member states triggering, since 2012 are: Germany, Portugal (including Madeira and Azores), Austria, Bulgaria, Poland, Greece, Spain, France, Finland, Croatia, Italy. Many activation were triggered by DG JRC, DG ECHO or associated users (mainly outside EU)

Emergency Management

## EMSN-039: Seismic risk assessment, Croatia

#### Service request 27/07/17

National Protection and Rescue Directorate on behalf of Croatian Crisis Management Association

#### **Activation Context**

 Croatia is one of the most vulnerable countries in Europe. The areas of the strongest seismic activity are also the areas of the largest population, economic and social importance.

#### **Activation Objective**

 To provide a general reference content to be used for the generation of risk assessment products including hazard, exposure, vulnerability and risk maps for seismic, landslide and flood hazard.

#### Products

- Risk assessment products, for four locations: Rijeka, Zagreb, Split and Dubrovnik:
  - **(Seismic risk**) Examples
  - Secondary landslide risk
  - Secondary flood risk (Zagreb)
- Mitigation measures with respect to all evaluated risks, evaluating and proposing adequate measures.

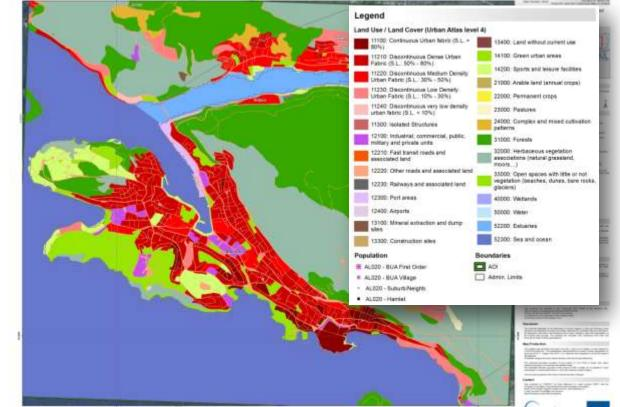


17



Emergency Management

# EMSN-039: Seismic risk assessment, Croatia

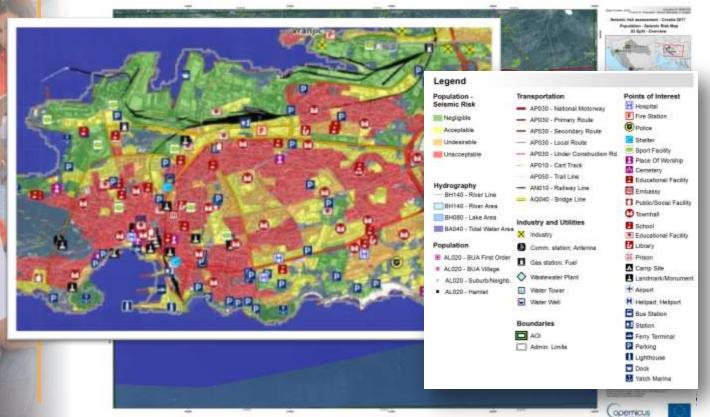


coerr

Emergency Management

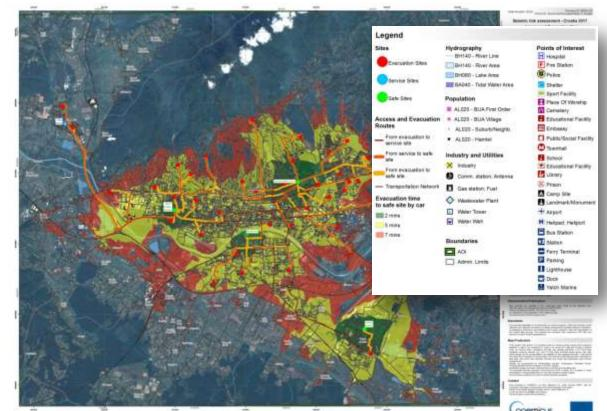
(A)

# EMSN-039: Seismic risk assessment, Croatia Seismic risk to population



Emergency Management

#### EMSN-039: Seismic risk assessment, Croatia Evacuation routes



Emergency Management

# EMSN034: Coastal flood risk analysis for population and assets, Portugal

AOI: 1: Caparica, Setúbal, Portugal

Service request 21/04/17: Autoridade Nacional Protecao Civil (ANPC)

#### Scope

Products

The scope of the service request EMSN-034 was to generate **pre-disaster situation analyses** and maps to provide thematic information supporting **planning for contingencies on vulnerable coastal areas in Caparica.** 

#### Examples

**Flood risk maps** considering hazard, exposure and vulnerability (physical, social, economic, environmental) with respect to assets and population. Two methodologies used (the one provided and one alternative considering physical and socio-economic vulnerability)

- Coastal erosion hazard maps
- Maps with mitigation measures, plans for disasater preparedness and response mechanisms
- UAV orthophotos and DSM





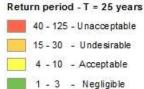
Emergency Management

# EMSN034: Coastal flood risk analysis for population and assets, Portugal



#### Legend

Risk Level (%) Occasional Scenario (Methodology #1)





## Copernicus Data Policy Principles

Emergency Management

To maximize the use of value-added information produced by Copernicus, the data is made available to the public on a **full**, **open**\* **and free of charge basis**.

Public Authorities can access the **imagery** which are or were used during any of the Rapid Mapping and Risk & Recovery Mapping activations, upon registration and signature of the applicable Terms and Conditions.

\*However, under exceptional circumstances, dissemination restrictions may be imposed for security reasons or the protection of third party rights



## Who can use CEMS Mapping services?

Emergency Management

Authorized Users may trigger the service directly to the European Response Coordination Centre (ERCC)

• National Focal Points (NFPs) in EU Member States and in countries participating in the European Civil Protection Mechanism as well as EC Services (DGs) and the Situation Room of the EEAS.

**Associated Users** must go through the Authorised Users to trigger the service

- local, regional and other public entities
- International Governmental Organisations (e.g. UN agencies, World Bank), and National & International Non-Governmental Organisations
- entities and institutions within the EEAS sphere such as EU Delegations, the INTCEN, the EU Satellite Centre

**General Public Users** are not authorised to trigger the service, but can be informed of an activation request through the Copernicus EMS portal

European



Emergency Management

> Copernicus EMS Mapping service: <u>www.emergency.copernicus.eu/mapping</u>

> > Copernicus Support Office <u>support@copernicus.eu</u>

For activating Copernicus EMS contact ERCC at <u>echo-ercc@ec.europa.eu</u>





7th Annual UN-SPIDER Conference in Beijing

United Nations International Conference on Space-based Technologies for Disaster Risk Reduction - "Building resilience through Integrated Applications"

Plenary Session 1 - Policy and institutional arrangements for integrating 'space' in DRR decision making 23 October 2017

## Integrating "space" in DRR decision making at regional and international level:

Emergency Management the EU Copernicus Emergency Management Service

Fabio Giulio-Tonolo, ITHACA, Italy - info@ithacaweb.org Slides jointly prepared with e-GEOS and JRC

