













Exposure







Copernicus Emergency Management Service

Overview





UN-SPIDER Bonn International Conference (virtual) Space-based Solutions for Disaster Management in Africa

Presented by Vera Thiemig on behalf of the CEMS Flood group 17 November 2021



Overview of CEMS





EU's Earth Observation Programme



6 services use Earth Observation data to deliver ...











Overview of CEMS



OPERATIONS

- CEMS operational activity since 2012
- Managed by the Joint Research Center of the **European Commission**

PURPOSE AND IMPACT

- Supports all actors involved in the management of natural or manmade disasters and in particular the EU's Emergency Response & Coordination Centre (ERCC)
- Addresses all phases of the disaster management cycle from preparedness, response to recovery and prevention
 - Preparedness: forecasts
 - · Response: rapid maps and monitoring of events
 - Recovery & prevention: risk assessment for specific hazards and postdisaster recovery maps

THE COPERNICUS EMERGENCY MANAGEMENT SERVICE





On Demand Mapping : Overview



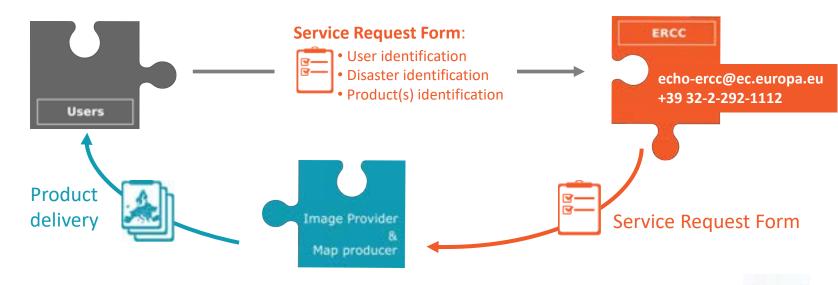






Workflow for On-Demand Mapping

- Direct activation only by Authorised Users (Civil Protection):
 - 31 focal points: 27 EU MS + Norway + Iceland + UK + EC Services + EEAS
- Not-authorised users incl. international users can activate through the EU's Emergency Response Coordination Centre (ERCC)





Rapid Mapping Product Portfolio

PRE-EVENT POST-EVENT Reference (10h*) Monitoring Monitoring Delineation Crisis Information Flooded Area Detailed (24/11/2019 05:43 UTC) damage assessment Flood delineation in France, 2019 (EMSR411) Crisis Information Wildfires Australia, Pre-volcanic eruption in the 2019 (EMSR408) Philippines, 2019 (EMSR418) * Production time after image reception 1° impact info delivery within 24h from user request

Earthquake & Tsunami in Indonesia, 2018 (EMSR317)



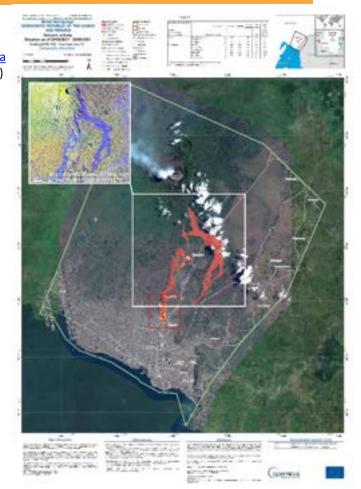
Rapid Mapping Examples

Tropical Cyclone Eloise 22-23 January 2021, Mozambique

(https://emergency.copernicus.eu/ mapping/list-ofcomponents/EMSR495) Nyiragongo volcano 22 May 2021, Congo, Rwanda

(https://emergency.copernicus.eu/mapping/list-of-components/EMSR513)







Risk & Recovery Portfolio

- **Production** during working hours
- Supports preparedness & recovery activities
- **Delivery** in days (standard products) or 1-2 month (tailored studies)
- Uses satellite imagery and other data

Standard Products (examples) Digital Surface Model Modelled flood extent for major events Temporal analyses of occurred flood events Reconstruction monitoring Ground deformation analyses Impact assessment/exposure analysis for assets & population Post-disaster soil erosion risk assessment Post-disaster landslide risk assessment Population displacement location







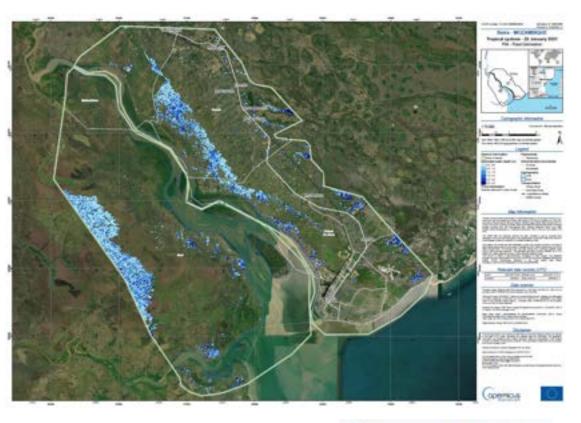




Example

Post-event analysis tropical cyclone Eloise

- Two areas of interest (proximity of Beira)
- DG ECHO/African Risk Capacity Agency
- https://emergency.coperni cus.eu/mapping/list-ofcomponents/EMSN086







Overview of CEMS

THE COPERNICUS EMERGENCY MANAGEMENT SERVICE





CEMS Flood forecast and monitoring service



https://www.globalfloods.eu/

GloFAS = Global Flood Awareness System

GFM = Global Flood Monitoring



GloFAS and GFM provide:

- Global hydrological ensemble forecasts updated daily
- Global, SAR-based, flood monitoring with timeliness of >8hours and revisit frequency of 3-12 days at 20m resolution (under dev.)
- Map products and datasets through dedicated web and data services
- Highlights of expected flooding and associated flood risk level over next 30 days
- Seasonal hydrological outlook showing wet/dry anomalies over next 16 weeks





Early Warning & Monitoring - Droughts



https://edo.jrc.ec.europa.eu/

GDO = Global Drought Observatory

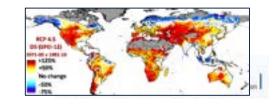
GDO provides

- Early warning, monitoring and forecasting of droughts and their likely impacts, based on satellite data, hydro-meteorological modelling and in-situ observations.
- Based on a conceptual model of drought risk

• For Whom?

- European Emergency Response Coordination Centre (ERCC)
- Global Disaster Alert and Coordination System (GDACS)
- International aid organizations, EEAS, UNCCD





For Europe: https://edo.jrc.ec.europa.eu/

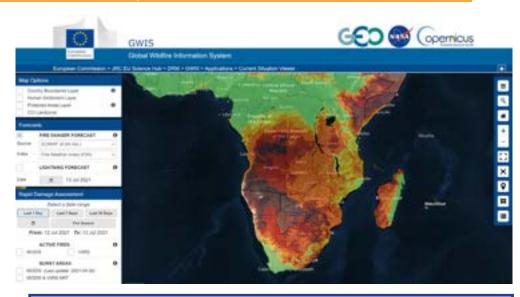


Forest Fire Information System



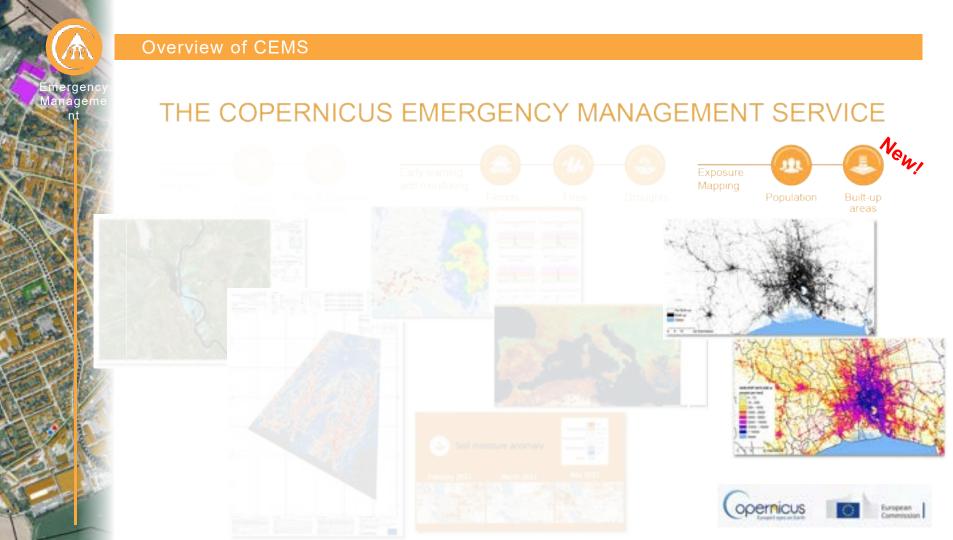
http://gwis.jrc.ec.europa.eu

- Joint initiative between GEO, NASA and JRC
- Not yet fully operational in CEMS (integration ongoing)
- provide a comprehensive view and evaluation of fire regimes and fire effects at global level
- provide tools to support operational wildfire management from national to global scales.
- Complements national fire information systems through the provision of harmonised data, methods and standards
- Users: EC DGs and Services, EP, national/regional forest fire and civil protection services, FAO, UNECE, UNISDR



Main outputs

- > Fire danger forecast
 - Fire danger forecast up to 10 days in advance on the bases of the Canadian Fire Weather Index (FWI)
- **≻**Active fire detection (MODIS, VIIRS)
- ➤ Near real time burnt areas (MODIS, VIIRS)
- **Country profiles (fire regimes)**





Exposure Mapping: the Global Human Settlement Layer

Exposure Mapping

- Information on exposed population, housing and other assets is fundamental to manage crisis and reduce disaster risk
- The new CEMS component provides accurate information derived from satellite and census data on the presence and characteristics of settlements and population
- Products are already used by all CMES services





Exposure Mapping: the Global Human Settlement Layer

The GHSL exposure mapping products

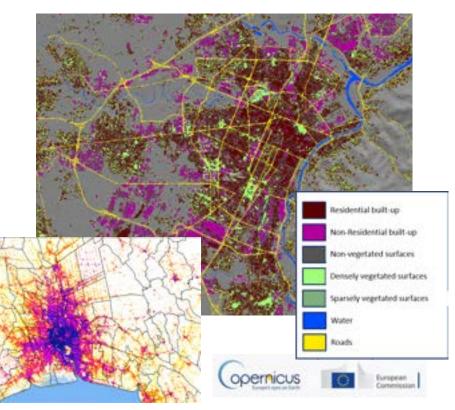
 Global built-up fraction data at 10 m spatial resolution based on Copernicus Sentinel data

 Global built-up change from historical Landsat data (1975-2018)

 Global Population density maps at 100 m spatial resolution

Annual updates of spatial grids

Planned starting date of built-up area production 2022



All services and products presented are <u>free</u> and <u>open</u> for everyone!

https://emergency.copernicus.eu/

